

Doc. # 567711

Fee: \$46.00

OFFICE OF COUNTY RECORDER MORRISON COUNTY, MINNESOTA

Pages: 28

Certified, filed and/or Recorded on:February 19, 2020 3:00 PM

Eileen Holtberg, Morrison County Recorder

Well Certificate [] Received Received from: LITTLE FALLS, CITY OF Returned To: LITTLE FALLS, CITY OF 100 7TH AVENUE NE LITTLE FALLS, MN 56345



LITTLE FALLS/MORRISON COUNTY AIRPORT AIRPORT ZONING ORDINANCE LITTLE FALLS, MINNESOTA JANUARY 2020

Adopted: February 1, 1979 Amended: December 2, 1993 Amended: January 8, 2020

Adopted and Amended by the Little Falls/Morrison County Joint Airport Zoning Board





LITTLE FALLS/MORRISON COUNTY AIRPORT

AIRPORT ZONING ORDINANCE

LITTLE FALLS, MINNESOTA

JANUARY 2020

Adopted: February 1, 1979

Amended: December 2, 1993

Amended: January 8, 2020

Adopted and Amended by the Little Falls/Morrison County Joint Airport Zoning Board

TABLE OF CONTENTS

TITLE AND INTRODUCTION
SECTION I: PURPOSE AND AUTHORITY
SECTION II: SHORT TITLE
SECTION III: DEFINITIONS
SECTION IV: AIR SPACE OBSTRUCTION ZONING
SECTION V: LAND USE SAFETY ZONING
SECTION VI: AIRPORT MAP
SECTION VII: NONCONFORMING USES
SECTION VIII: PERMITS
SECTION X: HAZARD MARKING AND LIGHTING 12
SECTION XI: AIRPORT ZONING ADMINISTRATOR
SECTION XII: BOARD OF ADJUSTMENT
SECTION XIII: APPEALS
SECTION XIV: JUDICIAL REVIEW
SECTION XV: PENALTIES
SECTION XVI: CONFLICTS
SECTION XVII: SEVERABILITY
SECTION XVIII: EFFECTIVE DATE
EXHIBIT A
EXHIBIT B: AIRPORT ZONING MAPS
B1: EXISTING AIRSPACE ZONING MAP
B2: FUTURE AIRSPACE ZONING MAP
B2: EXISTING AIRSPACE ZONING MAP
B3: FUTURE LAND USE ZONING MAP
B4: EXISTING LAND USE ZONING MAP
B5: RUNWAY 13 LAND USE ZONING DETAIL
B6: RUNWAY 31 LAND USE ZONING DETAIL
B7: EXISTING RUNWAY 18/36 LAND USE ZONING DETAIL
B8: FUTURE RUNWAY 18/36 LAND USE ZONING DETAIL

ť

ć

.

TITLE AND INTRODUCTION

LITTLE FALLS/MORRISON COUNTY AIRPORT ZONING ORDINANCE

AN ORDINANCE REGULATING AND RESTRICTING THE HEIGHT OF STRUCTURES AND OBJECTS OF NATURAL GROWTH, AND OTHERWISE REGULATING THE USE OF PROPERTY, IN THE VICINITY OF THE LITTLE FALLS/MORRISON COUNTY AIRPORT BY CREATING THE APPROPRIATE ZONES AND ESTABLISHING THE BOUNDARIES THEREOF; PROVIDING FOR CHANGES IN THE RESTRICTIONS AND BOUNDARIES OF SUCH ZONES; DEFINING CERTAIN TERMS USED HEREIN; REFERRING TO THE LITTLE FALLS/MORRISON COUNTY AIRPORT ZONING MAP WHICH IS INCORPORATED IN AND MADE A PART OF THIS ORDINANCE; PROVIDING FOR ENFORCEMENT; ESTABLISHING A BOARD OF ADJUSTMENT; AND IMPOSING PENALTIES; WAS ADOPTED BY THIS BOARD ON DECEMBER 2, 1993.

AN ORDINANCE AMENDING AND REPLACING THE AIRPORT ZONING ORDINANCE TO INCORPORATE ZONING FOR FUTURE RUNWAY 18-36; TO INCORPORATE ZONING FOR EXISTING RUNWAY 18-36 UNTIL THE RUNWAY IS DECOMISSIONED; TO REMOVE RUNWAY 5-23; TO REDESIGNATE RUNWAY 12-30 TO RUNWAY 13-31; TO CHANGE RUNWAY APPROACH STANDARDS; TO CHANGE HORIZONTAL SURFACE STANDARDS FOR AN OTHER-THAN-UTILITY RUNWAY 13-31; TO CHANGE THE LENGTHS OF SAFETY ZONE A AND B TO REFLECT ACTUAL RUNWAY 13-31 LENGTH; TO REVISE PROCEDURAL REQUIREMENTS; AND TO UPDATE OTHER PROVISIONS OF THE AIRPORT ZONING ORDINANCE IS NOW IN ORDER.

IT IS HEREBY ORDAINED BY THE LITTLE FALLS/MORRISON COUNTY JOINT AIRPORT ZONING BOARD PURSUANT TO THE AUTHORITY CONFERRED BY MINNESOTA STATUTES SECTION 360.061 THROUGH 360.074, THAT THE AS FOLLOWS:

Airport Zoning Ordinance Little Falls/Morrison County Airport January 2020 Page 2 of 18

SECTION I: PURPOSE AND AUTHORITY

The Little Falls/Morrison County Joint Airport Zoning Board, created and established by joint action of the City Council of the City of Little Falls, the Board of Commissioners of Morrison County, and the Town Boards of Little Falls Township pursuant to the provisions and authority of Minnesota Statutes Section 360.063, hereby finds and declares that:

- A. An airport hazard endangers the lives and property of users of the Little Falls/Morrison County Airport, and property or occupants of land in its vicinity; and also if of the obstructive type, in effect reduces the size of the area available for the landing, takeoff, and maneuvering of aircraft, thus tending to destroy or impair the utility of said Airport and the public investment therein.
- B. The creation or establishment of an airport hazard is a public nuisance and an injury to the region served by the Little Falls/Morrison County Airport.
- C. For the protection of the public health, safety, order, convenience, prosperity, and general welfare, and for the promotion of the most appropriate use of land, it is necessary to prevent the creation or establishment of airport hazards.
- D. The prevention of these airport hazards should be accomplished, to the extent legally possible, by the exercise of the police power without compensation.
- E. The prevention of the creation or establishment of airport hazards, and the elimination, removal, alteration, mitigation, or marking and lighting of existing airport hazards are public purposes for which political subdivisions may raise and expend public funds.
- F. The Little Falls/Morrison County Airport is an essential public facility that serves an important public transportation role and provides a public good.
- G. This Ordinance amends and replaces the Little Falls/Morrison County Airport Zoning Ordinance adopted February 1, 1979 and amended December 2, 1993.

SECTION II: SHORT TITLE

This Ordinance shall be known as the "Little Falls/Morrison County Airport Zoning Ordinance." Those sections of land affected by this Ordinance are indicated in Exhibit "A", which is attached to this Ordinance.

SECTION III: DEFINITIONS

As used in this Ordinance, unless the context otherwise requires:

"*AIRPORT*" means the Little Falls/Morrison County Airport located in Sections 17, 20 and 21 of Township 40 North, Range 32 West.

"AIRPORT ELEVATION" means the established elevation of the highest point on the usable landing area which elevation is established to be 1,122.9 feet above mean sea level.

"AIRPORT HAZARD" means any structure, tree, or use of land which obstructs the air space required for, or is otherwise hazardous to, the flight of aircraft in landing or taking off at the airport; and any use of land which is hazardous to persons or property because of its proximity to the airport.

"COMMISSIONER" means the Commissioner of the Minnesota Department of Transportation.

"CONFORMING USE" means any structure, tree, or object of natural growth, or use of land that complies with all the applicable provisions of this Ordinance or any amendment to this ordinance.

"*DWELLING*" means any building or portion thereof designed or used as a residence or sleeping place of one or more persons.

"ESTABLISHED RESIDENTIAL NEIGHBORHOOD IN A BUILT UP URBAN AREA" (ERN - BUUA) means an area which, if it existed on or before January 1, 1978 <u>shall be</u> <u>considered a conforming use that shall not be prohibited</u> except as provided in SECTION V B 5, EXEMPTIONS - ESTABLISHED RESIDENTIAL NEIGHBORHOODS.

"HEIGHT," for the purpose of determining the height limits in all zones set forth in this Ordinance and shown on the zoning map, the datum shall be mean sea level elevation unless otherwise specified.

"LANDING AREA" means the area of the airport used for the landing, taking off, or taxiing of aircraft.

"LOW DENSITY RESIDENTIAL STRUCTURE" means a single-family or two-family home.

"LOW DENSITY RESIDENTIAL LOT" means a single lot located in an area which is zoned for single-family or two-family residences and in which the predominant land use is such type of residences.

"*NONCONFORMING USE*" means any pre-existing structure, tree, natural growth, or land use which is inconsistent with the provisions of this Ordinance or an amendment hereto.

"NONPRECISION INSTRUMENT RUNWAY" means a runway having an existing or planned straight-in instrument approach procedure utilizing air navigation facilities with only horizontal guidance, and for which no precision approach facilities are planned or indicated on an approved planning document.

"OTHER THAN UTILITY RUNWAY" means a runway that is constructed for and intended to be used by jet aircraft or aircraft of more than 12,500 pounds maximum gross weight; or is 4,900 feet or more in length.

"PERSON" means an individual, firm, partnership, corporation, company, association, joint stock association, or body politic, and includes a trustee, receiver, assignee, administrator, executor, guardian, or other representative.

"*PLANNED*," as used in this Ordinance, refers only to those proposed future airport developments that are so indicated on a planning document having the approval of the Federal Aviation Administration, Minnesota Department of Transportation Office of Aeronautics, City of Little Falls, and Morrison County.

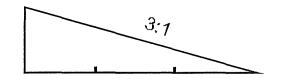
"PRECISION INSTRUMENT RUNWAY" means a runway having an existing instrument approach procedure utilizing an Instrument Landing System (ILS), a Microwave Landing System (MLS), or a Precision Approach Radar (PAR), a Transponder Landing System (TLS), or a satellite-based system capable of operating to the same level of precision guidance provided by the other included systems. Also, a runway for which a precision instrument approach system is planned and is so indicated on an approved planning document.

"RUNWAY" means any existing or planned paved surface or turf covered area of the airport which is specifically designated and used or planned to be used for the landing and/or taking off of aircraft. The runways at the Little Falls/Morrison County Airport define the land use and airspace surfaces protected under this ordinance. The coordinates of the runway ends based on the Airport Layout Plan prepared April 2014 are as follows:

Runway End	Latitude	Longitude
13	N45° 57' 09.42"	W94° 21' 03.99"
31	N45° 56' 42.64"	W94° 20' 20.93"
18 (Future)	N45° 57' 10.87"	W94° 20' 58.43"
36 (Future)	N45° 56' 42.68"	W94° 20' 59.49"
18 (Existing)	N45° 57' 13.84"	W94° 20' 55.39"
36 (Existing)	N45° 56' 45.65"	W94° 21' 02.67"

Note: Coordinates are NAD83

"SLOPE" means an incline from the horizontal expressed in an arithmetic ratio of horizontal magnitude to vertical magnitude.



Slope = 3:1 = 3 feet horizontal to 1-foot vertical

"STRUCTURE" means an object constructed or installed by man, including, but without limitations, buildings, towers, smokestacks, earth formations, and overhead transmission lines.

"TRAVERSE WAYS," for the purpose of determining height limits as set forth in this Ordinance, shall be increased in height by 17 feet for interstate highways; 15 feet for all

Airport Zoning Ordinance Little Falls/Morrison County Airport January 2020 Page 5 of 18

other public roadways; 10 feet or the height of the highest mobile object that would normally traverse the road, whichever is greater, for private roads; 23 feet for railroads; and for waterways and all other traverse ways not previously mentioned, an amount equal to the height of the highest mobile object that would normally traverse it.

"TREE" means any object of natural growth.

"UTILITY RUNWAY" means a runway that is constructed for, and intended to be used by propeller-driven aircraft of 12,500 pounds maximum gross weight and less; and is less than 4,900 feet in length.

"VISUAL RUNWAY" means a runway intended solely for the operation of aircraft using visual approach procedures, with no straight-in instrument approach procedure and no instrument designation indicated on an approved planning document.

"WATER SURFACES" for the purpose of this ordinance, shall have the same meaning as land for the establishment of protected zones.

SECTION IV: AIR SPACE OBSTRUCTION ZONING

- A. AIR SPACE ZONES: In order to carry out the purpose of this Ordinance, as set forth above, the following air space zones are hereby established: Primary Zone, Horizontal Zone, Conical Zone, Approach Zone, and Transitional Zone, and whose locations and dimensions are as follows:
 - 1. PRIMARY ZONE: All that land which lies directly under an imaginary primary surface longitudinally centered on a runway and:
 - a. Extending 200 feet beyond each end of Runway 13-31 and future Runway 18-36.
 - b. Coinciding with each end of existing Runway 18-36 until the runway is decommissioned. At that point, there shall be no primary zone for existing Runway 18-36.

The elevation of any point on the primary surface is the same as the elevation of the nearest point on the runway centerline. The width of the primary surface is:

- c. 500 feet for Runway 13-31.
- d. 250 feet for future Runway 18-36.
- e. 250 feet for existing Runway 18-36 until the runway is decommissioned. At that point, there shall be no primary zone for existing Runway 18-36.
- 2. HORIZONTAL ZONE: All that land which lies directly under an imaginary horizontal surface 150 feet above the established airport elevation, or a height of 1,272.9 feet above mean sea level, the perimeter of which is constructed by swinging arcs of specified radii from the center of each end of the primary

surface of each runway and connecting the adjacent arcs by lines tangent to those arcs. The radius of each arc is:

- a. 10,000 feet for Runway 13-31.
- b. 5,000 feet for future Runway 18-36.
- c. 5,000 feet for existing Runway 18-36 until the runway is decommissioned. At that point, there shall be no horizontal zone for existing Runway 18-36.

When a 5,000-foot arc is encompassed by tangents connecting two adjacent 10,000-foot arcs, the 5,000-foot arc shall be disregarded in the construction of the perimeter of the horizontal surface.

- 3. CONICAL ZONE: All that land which lies directly under an imaginary conical surface extending upward and outward from the periphery of the horizontal surface at a slope of 20:1 for a horizontal distance of 4,000 feet as measured outward from the periphery of the horizontal surface.
- 4. APPROACH ZONE: All that land which lies directly under an imaginary approach surface longitudinally centered on the extended centerline at each end of a runway. The inner edge of the approach surface is at the same width and elevation as, and coincides with, the end of the primary surface. The approach surface inclines upward and outward at a slope of:
 - a. 34:1 for Runway 13-31.
 - b. 20:1 for future Runway 18-36.
 - c. 20:1 for existing Runway 18-36 until the runway is decommissioned. At that point, there shall be no approach zone for existing Runway 18-36.

The approach surface expands uniformly to a width of:

- a. 3,500 feet for Runway 13-31 at a distance of 10,000 feet, then continues at the same rate of divergence to the periphery of the conical surface.
- b. 1,250 feet for future Runway 18-36 at a distance of 5,000 feet, then continues at the same rate of divergence to the periphery of the conical surface.
- c. 1,250 feet for existing Runway 18-36 at a distance of 5,000 feet, then continues at the same rate of divergence to the periphery of the conical surface until the runway is decommissioned. At that point, there shall be no approach surface for existing Runway 18-36.
- 5. TRANSITIONAL ZONE: All that land which lies directly under an imaginary surface extending upward and outward at right angles to the runway centerline and centerline extended at a slope of 7:1 from the sides of the primary surfaces and from the sides of the approach surfaces until they intersect the horizontal surface or the conical surface. Transitional surfaces for those portions of the precision instrument approach surface which project through and beyond the

limits of the conical surface, extend a distance of 5,000 feet measured horizontally from the edge of the precision instrument approach surface and at right angles to the extended precision instrument runway centerline.

- B. HEIGHT RESTRICTIONS: Except as otherwise provided in this Ordinance, and except as necessary and incidental to airport operations, no structure or tree shall be constructed, altered, maintained, or allowed to grow in any air space zone created in SECTION IV A so as to project above any of the imaginary air space surfaces described in said SECTION IV A hereof. Where an area is covered by more than one height limitation, the more restrictive limitation shall prevail.
- C. BOUNDARY LIMITATIONS: The air space obstruction height zoning restrictions set forth in this section shall apply for a distance not to exceed one and one half miles beyond the perimeter of the airport boundary and in that portion of an airport hazard area under the approach zone for a distance not exceeding two miles from the airport boundary.

SECTION V: LAND USE SAFETY ZONING

- A. SAFETY ZONE BOUNDARIES: In order to carry out the purpose of this Ordinance, as set forth above, to restrict those uses which may be hazardous to the operational safety of aircraft operating to and from the Little Falls/Morrison County Airport, and, furthermore, to limit population and building density in the runway approach areas, thereby creating sufficient open space to protect life and property in case of an accident, there are hereby created and established the following land use safety zones:
 - 1. SAFETY ZONE A: All land in that portion of the approach zones of a runway, as defined in SECTION IV A hereof, which extends outward from the end of the primary surface a distance equal to two-thirds of the planned length of the runway, which distance shall be:
 - a. 2,674 feet for Runway 13-31.
 - b. 1,904 feet for future Runway 18-36.
 - c. 1,935 feet for existing Runway 18-36 until the runway is decommissioned. At that point, there shall be no Safety Zone A for existing Runway 18-36
 - 2. SAFETY ZONE B: All land in that portion of the approach zones of a runway, as defined in SECTION IV A hereof, which extends outward from Safety Zone A for a distance equal to one-third of the planned length of the runway, which distance shall be:
 - a. 1,336 feet for Runway 13-31.
 - b. 952 feet for future Runway 18-36.

- c. 967 feet for existing Runway 18-36 until the Runway is decommissioned. At that point, there shall be no Safety Zone B for existing Runway 18-36.
- 3. SAFETY ZONE C: All land which is enclosed within the perimeter of the horizontal zone, as defined in SUBSECTION IV A hereof, and which is not included in Safety Zone A or Safety Zone B.
- EXCEPTIONS ESTABLISHED RESIDENTIAL NEIGHBORHOODS: There are no lands designated as Established Residential Neighborhoods in Built-Up Urban Areas based upon the status of development existing on January 1, 1978.
- B. USE RESTRICTIONS:
 - 1. GENERAL: Subject at all times to the height restrictions set forth in SECTION IV B, no use shall be made of any land in any of the safety zones defined in SECTION V A which creates or causes interference with the operations of radio or electronic facilities on the airport or with radio or electronic communications between the airport and aircraft, make it difficult for pilots to distinguish between airport lights and other lights, results in glare in the eyes of pilots using the airport, impairs visibility in the vicinity of the airport, or otherwise endangers the landing, taking off, or maneuvering of aircraft.
 - 2. ZONE A: Subject at all times to the height restrictions set forth in Subsection IV B and to the general restrictions contained in Subsection V B 1, areas designated as Zone A shall contain no buildings, temporary structures, exposed transmission lines, or other similar above-ground land use structural hazards, and shall be restricted to those uses which will not create, attract, or bring together an assembly of persons thereon. Permitted uses may include, but are not limited to, such uses as agriculture (seasonal crops), horticulture, animal husbandry, raising of livestock, wildlife habitat, light outdoor recreation (non-spectator), cemeteries, and automobile parking.
 - 3. ZONE B: Subject at all times to the height restrictions set forth in Subsection IV B, and to the general restrictions contained in Subsection V B 1, areas designated as Zone B shall be restricted in use as follows:
 - a. Each use shall be on a site whose area shall not be less than three acres.
 - b. Each use shall not create, attract, or bring together a site population that would exceed 15 times that of the site acreage.
 - c. Each site shall have no more than one building plot upon which any number of structures may be erected.

d. A building plot shall be a single, uniform, and non-contrived area, whose shape is uncomplicated and whose area shall not exceed the following minimum ratios with respect to the total site area:

Lot Size	Ratio	Building Plot Area	Maximum Site Population
3.00 – 3.99 acres	12:1	10,900 sq. ft.	45 persons
4.00 – 5.99 acres	10:1	17,400 sq. ft.	60 persons
6.00 – 9.99 acres	8:1	32,600 sq. ft.	90 persons
10.00 - 19.99 acres	6:1	72,500 sq. ft.	150 persons
<u>></u> 20.00 acres	4:1	218,000 sq. ft.	300 persons

- e. The following uses are specifically prohibited in Zone B: Churches, hospitals, schools, theaters, stadiums, hotels, motels, trailer courts, campgrounds, and other places of frequent public or semipublic assembly.
- 4. ZONE C: Zone C is subject only to height restrictions set forth in SECTION V B, and to the general restrictions contained in SECTION V B 1.
- 5. EXEMPTIONS ESTABLISHED RESIDENTIAL NEIGHBORHOODS

There are no lands designated as Established Residential Neighborhoods in Built-Up Urban Areas based upon the status of development existing on January 1, 1978.

C. BOUNDARY LIMITATIONS: The land use zoning restrictions set forth in this section shall apply for a distance not to exceed one mile beyond the perimeter of the airport boundary and in that portion of an airport hazard area under the approach zone for a distance not exceeding two miles from the airport boundary.

SECTION VI: AIRPORT MAP

The several zones herein established are shown on the Little Falls/Morrison County Airport Zoning Maps consisting of eight (8) sheets, prepared by TKDA, and dated April 24, 2019, attached hereto and made a part hereof, which map, together with such amendments thereto as may from time to time be made, and all notations, references, elevations, data, zone boundaries, and other information thereon, shall be and the same is hereby adopted as part of this Ordinance.

SECTION VII: NONCONFORMING USES

<u>Regulations not retroactive</u>. The regulations prescribed by this Ordinance shall not be construed to require the removal, lowering, or other changes or alteration of any structure or tree not conforming to the regulations as of the effective date of this Ordinance, or otherwise interfere with the continuance of any nonconforming use. Nothing herein contained shall require any change in the construction, alteration, or intended use of any structure, the construction or alteration of which was begun prior to

January 2020 Page 10 of 18

the effective date of this Ordinance, and is diligently prosecuted and completed within two years thereof.

SECTION VIII: PERMITS

- A. FUTURE USES: Except as specifically provided in Paragraphs 1 and 2 hereunder, no material change shall be made in the use of land and no structure shall be erected, altered, or otherwise established in any zone hereby created unless a permit therefore shall have been applied for and granted by the zoning administrator, hereinafter, provided for. Each application for a permit shall indicate the purpose for which the permit is desired, with sufficient particularity to permit it to conform to the regulations herein prescribed. If such determination is in the affirmative, the permit shall be granted.
 - 1. However, a permit for a tree or structure of less than 75 feet of vertical height above the ground shall not be required in the horizontal and conical zones or in any approach and transitional zones beyond a horizontal distance of 4,200 feet from each end of the runway except when such tree or structure, because of terrain, land contour, or topographic features, would extend the height or land use limit prescribed for the respective zone.
 - 2. Nothing contained in this foregoing exception shall be construed as permitting or intending to permit any construction, alteration, or growth of any structure or tree in excess of any of the height limitations established by this ordinance as set forth in SECTION IV and the land use limitations set forth in SECTION V.
- B. EXISTING USES: Before any existing use or structure may be replaced, substantially altered or repaired, or rebuilt within any zone established herein, a permit must be secured authorizing such replacement, change, or repair. No permit shall be granted that would allow the establishment or creation of an airport hazard or permit a nonconforming use, structure, or tree to become a greater hazard to air navigation than it was on the effective date of this Ordinance or any amendments thereto, or than it is when the application for a permit is made. Except as indicated, all applications for such a permit shall be granted.
- C. NONCONFORMING USES ABANDONED OR DESTROYED: Whenever the zoning administrator determines that a nonconforming structure or tree has been abandoned or more than 80% torn down, deteriorated, or decayed, no permit shall be granted that would allow such structure or tree to exceed the applicable height limit or otherwise deviate from the zoning regulations. Whether application is made for a permit under this paragraph or not, the zoning administrator may order the owner of the abandoned or partially destroyed nonconforming structure, at his own expense, to lower, remove, reconstruct, or equip the same in the manner necessary to conform to the provisions of this Ordinance. In the event the owner for the nonconforming structure shall neglect or refuse to comply with such order for

Airport Zoning Ordinance
Little Falls/Morrison County Airport

January 2020 Page 11 of 18

ten days after receipt of written notice of such order, the zoning administrator may, by appropriate legal action, proceed to have the abandoned or partially destroyed nonconforming structure lowered, removed, reconstructed, or equipped and assess the cost and expense thereof against the land on which the structure is or was located. Unless such an assessment is paid within ninety days from the service of notice thereof on the owner of the land, the sum shall bear interest at the rate of eight percent per annum from the date the cost and expense is incurred until paid, and shall be collected in the same manner as are general taxes.

SECTION IX: VARIANCES

Any person desiring to erect or increase the height of any structure, permit the growth of any tree, or use his property not in accordance with the regulations prescribed in this Ordinance may apply to the Board of Adjustment, hereinafter provided for, for a variance from such regulations. If a person submits an application for a variance by certified mail to the members of the Board and the Board fails to grant or deny the variance within four months after the last member receives the application, the variance shall be deemed to be granted by the Board. When the variance is granted by reason of the failure of the Board to act on the variance, the person receiving the variance shall notify the Board and the Commissioner, by certified mail, that the variance has been granted. The applicant shall include a copy of the original application for the variance with this notice to the Commissioner. The variance shall be effective sixty days after this notice is received by the Commissioner subject to any action taken by the Commissioner pursuant to Minnesota Statutes Section 360.063, Subdivision 6a. Such variances shall be allowed where it is duly found that a literal application or enforcement of the regulations would result in practical difficulty or unnecessary hardship, and relief granted would not be contrary to the public interest but do substantial justice and be in accordance with the spirit of this Ordinance provided any variance so allowed may be subject to any reasonable conditions that the Board or Commissioner may deem necessary to effectuate the purpose of this Ordinance.

The Board of Adjustment may request the following prior to making a decision:

- 1. A review of the variance application by the MnDOT Office of Aeronautics.
- 2. Airspace determination issued to the project proponent by the Federal Aviation Administration (FAA) for proposed action(s) requiring notice per Code of Federal Regulations, Title 14, Part 77.9.

SECTION X: HAZARD MARKING AND LIGHTING

A. NONCONFORMING USES: The owner of any nonconforming structure or tree is hereby required to permit the installation, operation, and maintenance thereon of such markers and lights as shall be deemed necessary by the zoning administrator, to indicate to the operators of aircraft in the vicinity of the airport the

Airport Zoning Ordinance Little Falls/Morrison County Airport January 2020 Page 12 of 18

presence of such airport hazards. Such markers and lights shall be installed, operated, and maintained at the expense of the airport owner.

B. PERMITS AND VARIANCES: Any permit or variance deemed advisable to effectuate the purpose of this Ordinance and be reasonable in the circumstances, and granted by the zoning administrator or Board, shall require the owner of the structure or tree in question, at his own expense, to install, operate, and maintain thereon such markers and lights as may be necessary to indicate to pilots the presence of an airport hazard.

SECTION XI: AIRPORT ZONING ADMINISTRATOR

It shall be the duty of the Little Falls Zoning Administrator and Morrison County Land Services Director to jointly administer and enforce the regulations within their respective jurisdictions prescribed herein. Applications for permits and variances shall be made to the respective Zoning Administrator upon a form furnished by them. Permit applications shall be promptly considered and granted or denied by them in accordance with the regulations prescribed herein. Variance applications shall be forthwith transmitted by the Zoning Administrator for action by the Board of Adjustment, hereinafter provided for.

SECTION XII: BOARD OF ADJUSTMENT

- A. ESTABLISHMENT: The City of Little Falls Planning Commission shall serve as the Board of Adjustment for the Little Falls/Morrison County Airport Zoning Ordinance.
- B. POWERS: The Board of Adjustment shall have and exercise the following powers:
 - 1. Hear and decide appeals from any order, requirement, decision, or determination made by the administrator in the enforcement of this Ordinance.
 - 2. Hear and decide special exceptions to the terms of this Ordinance upon which such Board of Adjustment under such regulations may be required to pass.
 - 3. Hear and decide specific variances.
- C. PROCEDURES:
 - 1. The Board of Adjustment shall adopt rules for its governance and procedure in harmony with the provisions of this Ordinance. Meetings of the Board of Adjustment shall be held at the call of the chairperson and at such other times as the Board of Adjustment may determine. The chairperson, or in his absence the acting chairperson, may administer oaths and compel the attendance of witnesses. All hearings of the Board of Adjustment shall keep minutes of its proceedings showing the vote of each member upon each question or, if absent or failing to vote, indicating such fact, and shall keep records of its examinations and other official actions, all of which shall immediately be filed in the office of the zoning administrator and shall be a public record.

- 2. The Board of Adjustment shall make written findings of facts and conclusions of law giving the facts upon which it acted and its legal conclusions from such facts in reversing, affirming, or modifying any order, requirement, decision, or determination which comes before it under the provisions of this ordinance.
- The City Council shall review and revise any recommendation of the Planning Commission. In reviewing such recommendations, the City Council may set a date for hearing thereon, not earlier than seven (7) days after nor more than thirty (30) days after the recommendation is made by the Planning Commission.

SECTION XIII: APPEALS

- A. Any person aggrieved, or any taxpayer affected by any decision of the zoning administrator made in his administration of this Ordinance may appeal to the Board of Adjustment. Such appeals may also be made by any governing body of a municipality, county, or airport zoning board, which is of the opinion that a decision of the zoning administrator is an improper application of this Ordinance as it concerns such governing body or board.
- B. All appeals hereunder must be commenced within 30 days of the zoning administrator's decision, by filing with the zoning administrator a notice of appeal specifying the grounds thereof. The zoning administrator shall forthwith transmit to the Board of Adjustment all the papers constituting the record upon which the action appealed from was taken. In addition, any person aggrieved, or any taxpayer affected by any decisions of the zoning administrator made in his administration of this Ordinance who desires to appeal such decision shall submit an application for a variance, by certified mail, to the members of the Board of Adjustment in the manner set forth in Minnesota Statutes Section 360.068, Subdivision 2.
- C. An appeal shall stay all proceedings in furtherance of the action appealed from, unless the zoning administrator certifies to the Board of Adjustment after the notice of appeal has been filed with it, that by reason of the facts stated in the certificate a stay would, in his opinion, cause imminent peril to life or property. In such case, proceedings shall not be stayed except by order of the Board of Adjustment on notice to the zoning administrator and on due cause shown.
- D. The Board of Adjustment shall fix a reasonable time for hearing appeals, give public notice and due notice to the parties in interest, and decide the same within a reasonable time. Upon the hearing, any party may appear in person, by agent, or by attorney.
- E. The Board of Adjustment may, in conformity with the provisions of this ordinance, reverse or affirm, in whole or in part, or modify the order, requirement, decision or determination appealed from and may make such order, requirement, decision or determination, as may be appropriate under the circumstances, and to that end shall have all the powers of the zoning administrator.

SECTION XIV: JUDICIAL REVIEW

Any person aggrieved, or taxpayer affected, by any decision of the Board of Adjustment, or any action of the Commissioner taken under Minnesota Statutes Section 360.063, Subdivisions 6 or 6a, or any governing body of a municipality or county, or an joint airport zoning board, which believes that a decision of a Board of Adjustment or action of the Commissioner is illegal may appeal in accordance with Chapter 14.

SECTION XV: PENALTIES

Every person who shall construct, establish, substantially change, alter or repair any existing structure or use, or permit the growth of any tree without having complied with the provision of this Ordinance or who, having been granted a permit or variance under the provisions of this Ordinance, shall construct, establish, substantially change or substantially alter or repair any existing growth or structure or permit the growth of any tree, except as permitted by such permit or variance, shall be guilty of a misdemeanor and shall be punished by a fine of not more than \$1,000 or imprisonment for not more than 90 days or by both. Each day a violation continues to exist shall constitute a separate offense. The airport zoning administrator may enforce all provisions of this Ordinance through such proceedings for injunctive relief and other relief as may be proper under the laws of Minnesota Statutes Section 360.073 and other applicable law.

SECTION XVI: CONFLICTS

Where there exists a conflict between any of the regulations or limitations prescribed in this Ordinance and any other regulations applicable to the same area, whether the conflict be with respect to the height of structures or trees, the use of land, or any other matter, the more stringent limitation or regulation shall govern and prevail.

SECTION XVII: SEVERABILITY

- A. In any case in which the provision of this Ordinance, although generally reasonable, is held by a court to interfere with the use or enjoyment of a particular structure or parcel of land to such an extent, or to be so onerous in their application to such a structure or parcel of land, as to constitute a taking or deprivation of that property in violation of the constitution of this state or the constitution of the United States, such holding shall not affect the application of this Ordinance as to other structures and parcels of land, and to this end the provisions of this Ordinance are declared to be severable.
- B. Should any section or provision of this Ordinance be declared by the courts to be unconstitutional or invalid, such decision shall not affect the validity of the Ordinance as a whole or any part thereof other than the parts so declared to be unconstitutional or invalid.

SECTION XVIII: EFFECTIVE DATE

This ordinance shall take effect on the 8th day of January, 2020. Copies thereof shall be filed with the Commissioner through the Office of Aeronautics, State of Minnesota, and the Register of Deeds, Morrison County, Minnesota.

Passed and adopted after public hearing by the Little Falls/Morrison County Joint Airport Zoning Board this 8th day of January, 2020.

Kyle Mensmann, Chairperson

Bob Otremba, Vice Chairperson

1

Carl Rydeen, Secretary

Com

Tom Deml, Member

Venn a Pat Henry, Member

IN

Al Stencel, Member

Mone

Jerome Valentine, Member

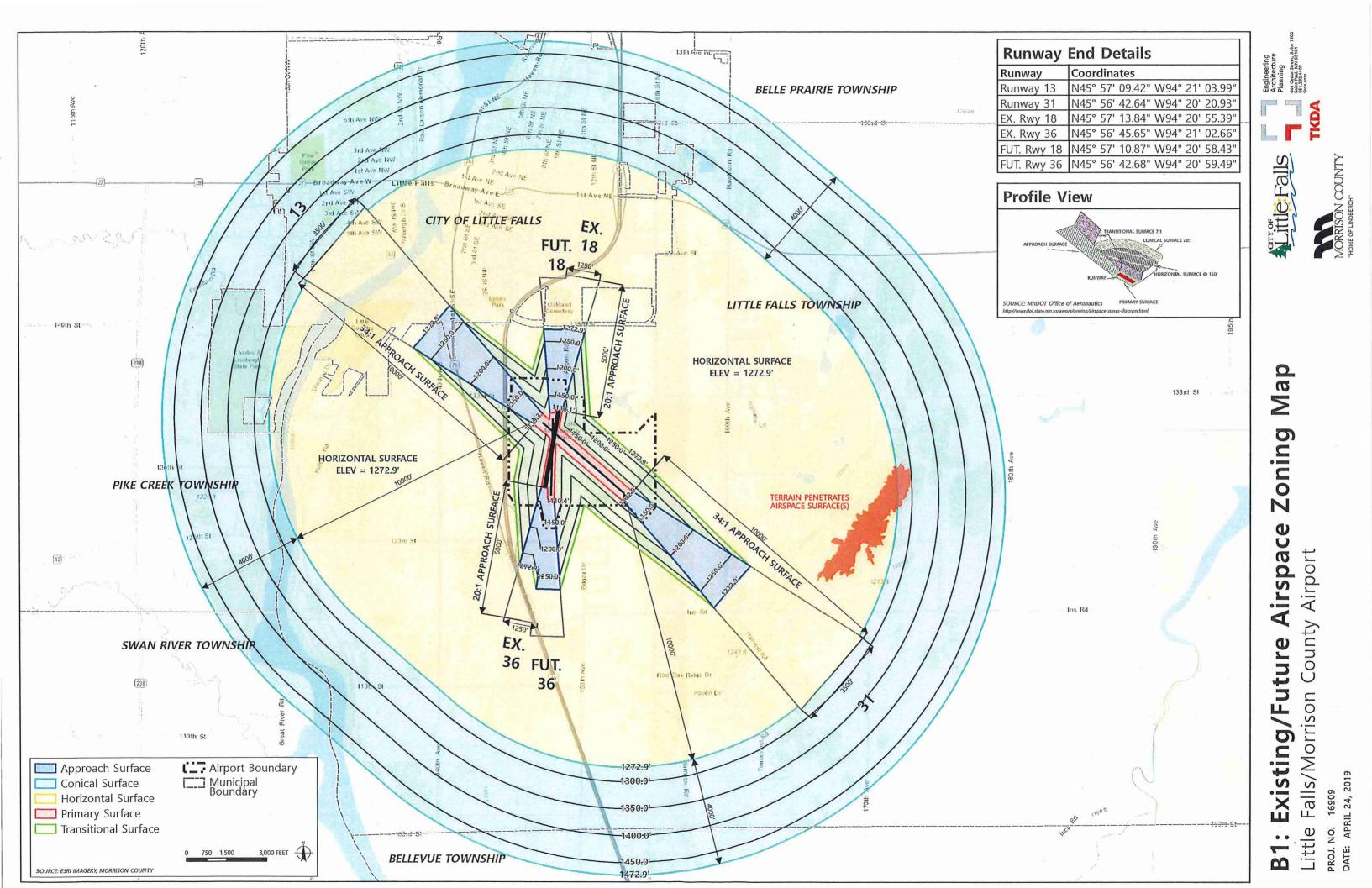
EXHIBIT A

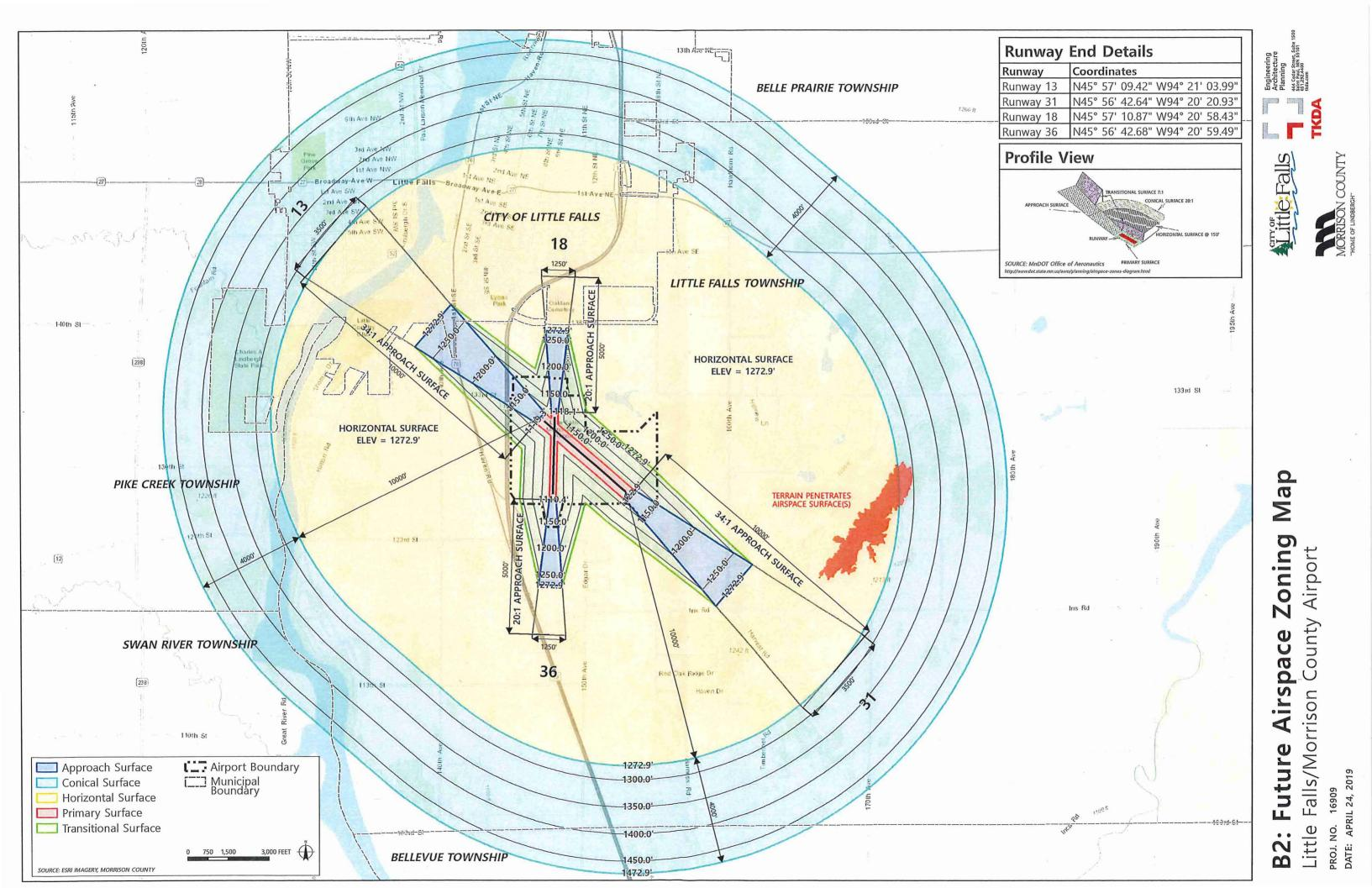
LITTLE FALLS/MORRISON COUNTY AIRPORT ZONING ORDINANCE This Ordinance affects all or a portion of the following sections of land:

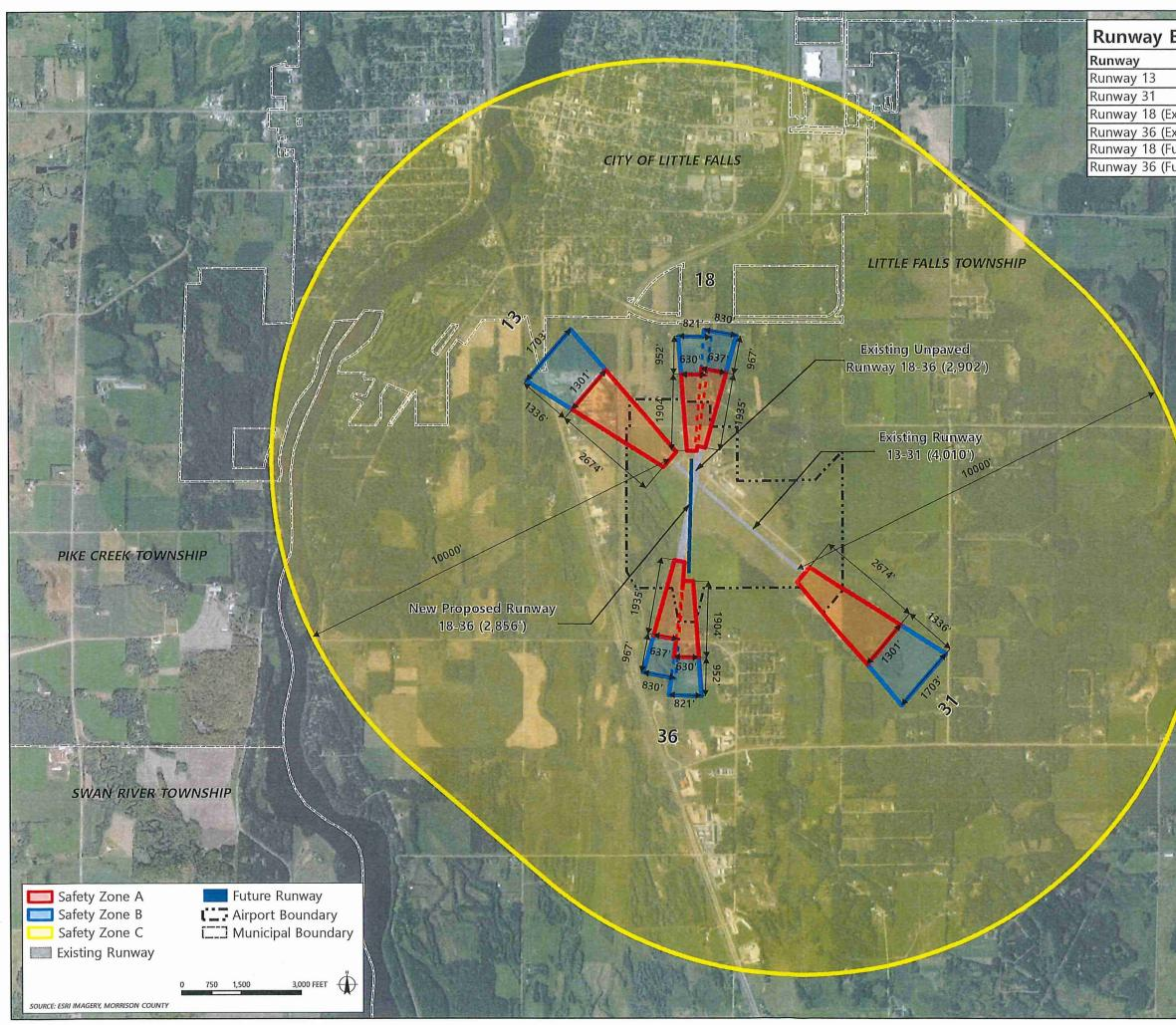
NAME AND NUMBER OF TOWNSHIP	AIR SPACE OBSTRUCTION ZONING: Section IV of Ordinance; Page B1 and B2 of the Zoning Map.	LAND USE SAFETY ZONING: Section V of Ordinance; Page(s) B2, B3, B4, B5, B6, B7, and B8 of the Zoning Map.
<u>City of Little Falls</u> T40N, R32W T41N, R32W T129N, R29W T129N, R30W	<u>Sections:</u> T40N, R32W: 7, 8, 9, 16, 17, 18 T41N, R32W: 34, 35, 36 T129N, R29W: 17, 18, 19, 30 T129N, R30W: 13, 24, 25	<u>Sections:</u> T40N, R32W: 7, 8, 9, 16, 17, 18 T129N, R29W: 17, 18, 19, 30 T129N, R30W: 25
<u>Little Falls Township</u>	<u>Sections:</u>	<u>Sections:</u>
T40N, R32W	9, 10, 11, 14-23, 26-35	T40N, R32W: 11, 35
<u>Belle Prairie Township</u>	<u>Sections:</u>	<u>Sections:</u>
T41N, R32W	34, 35, 36	N/A
<u>Bellevue Township</u>	<u>Sections:</u>	<u>Sections:</u>
T39N, R32W	3, 4, 5	N/A
<u>Swan River Township</u> T128N, R29W T128N, R30W	<u>Sections:</u> 6 1	<u>Sections:</u> N/A
<u>Pike Creek Township</u>	<u>Sections:</u>	<u>Sections:</u>
T129N, R29W	T129N, R29W: 30	T129N, R29W: 30
T129N, R30W	T129N, R30W: 13, 24, 25, 36	T129N, R30W: 25, 36

•

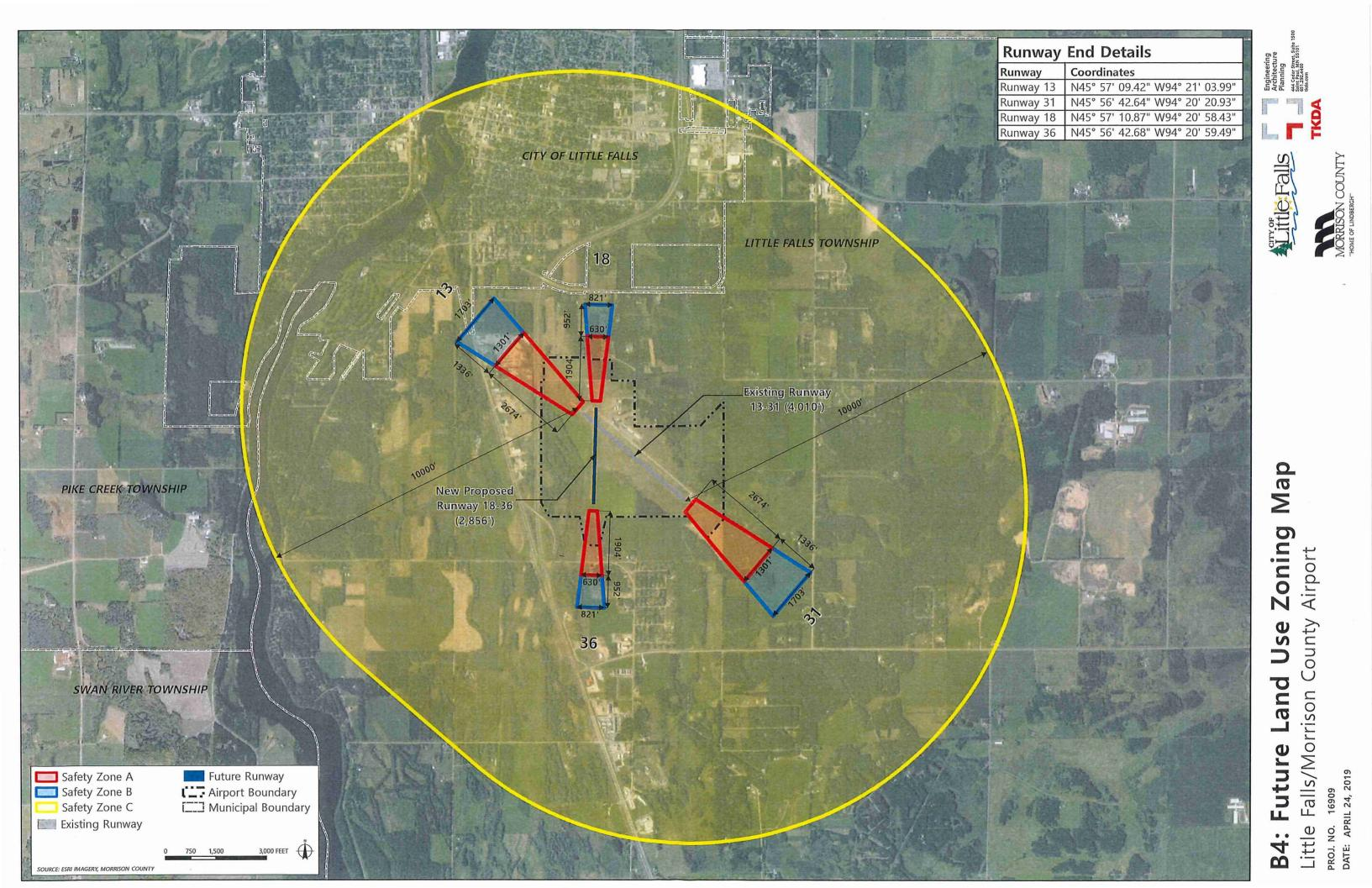
r

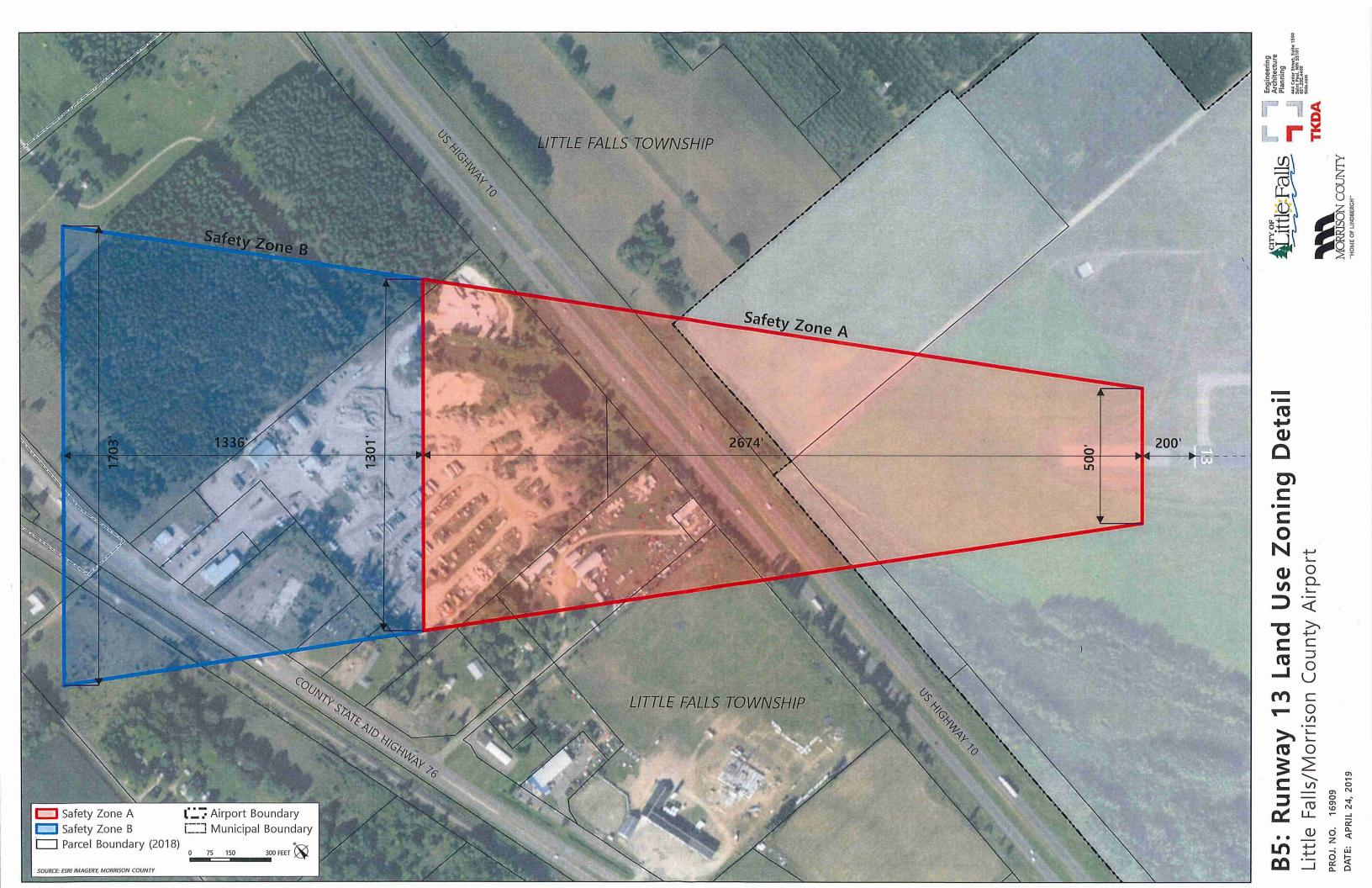


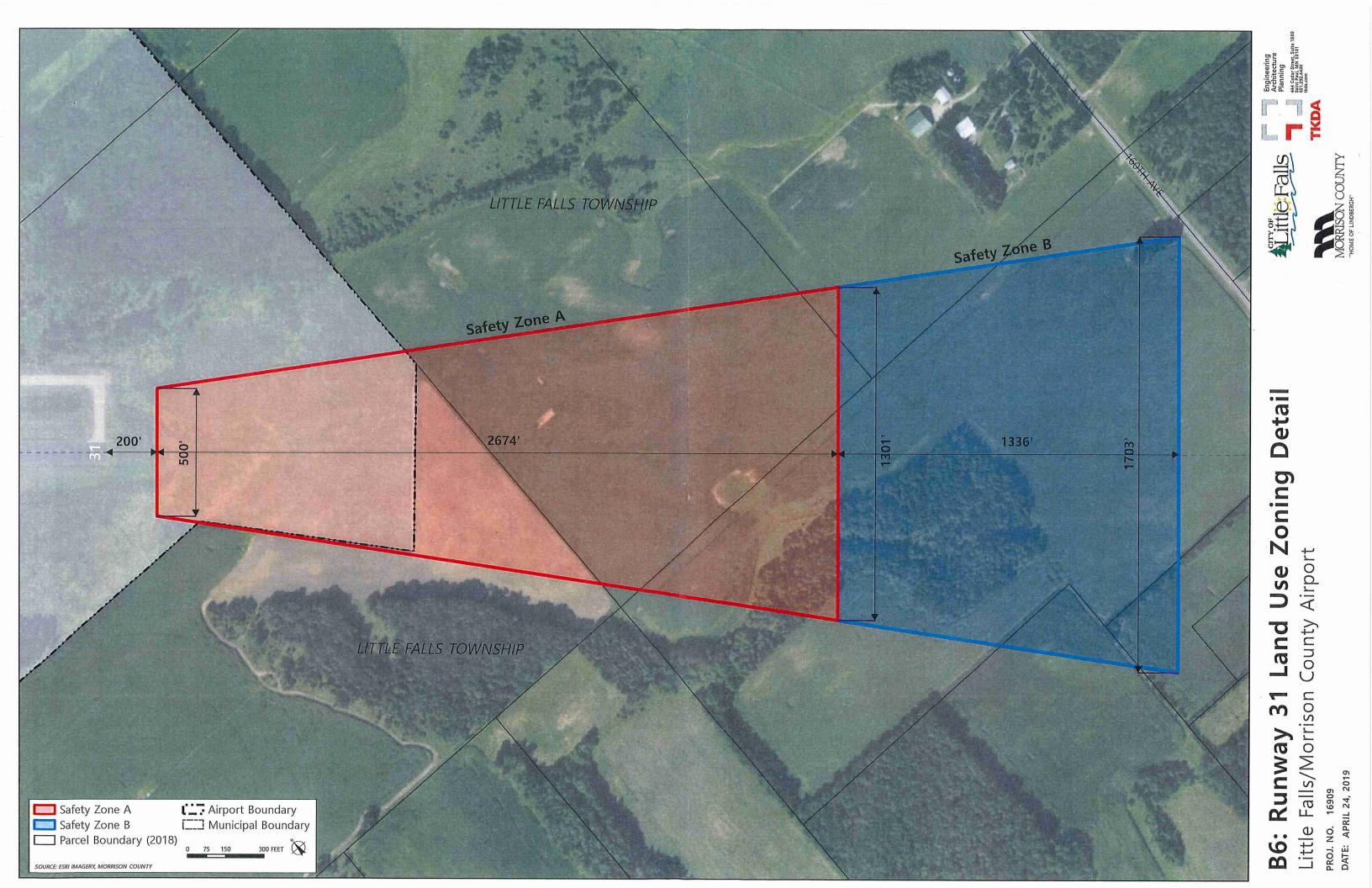


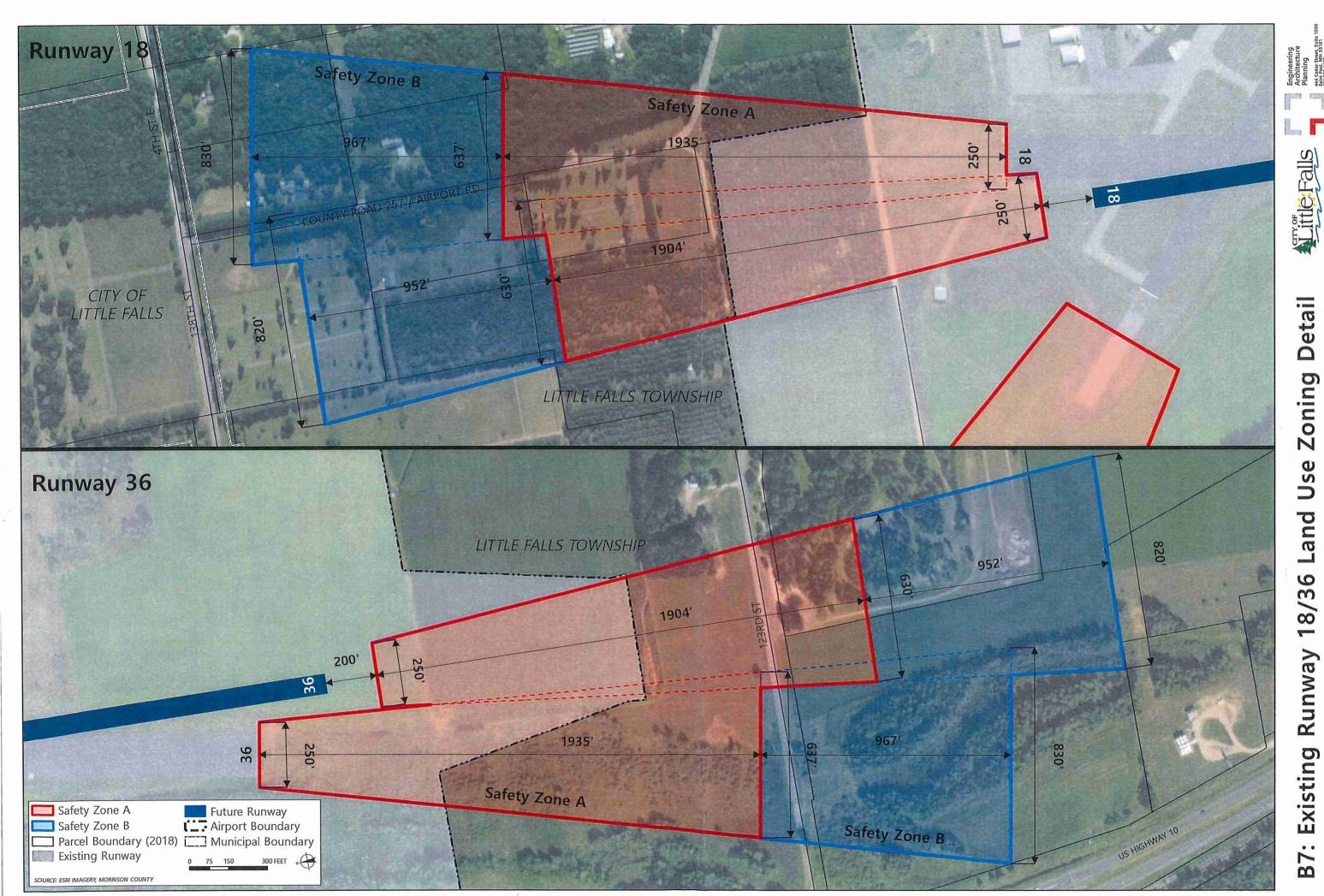


		8					
/ End Details							
	Coordinates	Engineering Architecture Planning 44 Cear Street, St Sengaran Sengaran Satarom					
	N45° 57' 09.42" W94° 21' 03.99"	ingin Archii Vlann S1.292. da.com					
	N45° 56' 42.64" W94° 20' 20.93"						
(Existing)	N45° 57' 13.84" W94° 20' 55.39"						
(Existing)	N45° 56' 45.65" W94° 21' 02.67"						
(Future)	N45° 57' 10.87" W94° 20' 58.43"						
(Future)	N45° 56' 42.68" W94° 20' 59.49"	<u>v</u>					
		ALITY OF ALISE FAILS					
		B3: Existing Land Use Zoning Map Little Falls/Morrison County Airport PROL NO. 16909 DATE: APRIL 24, 2019					







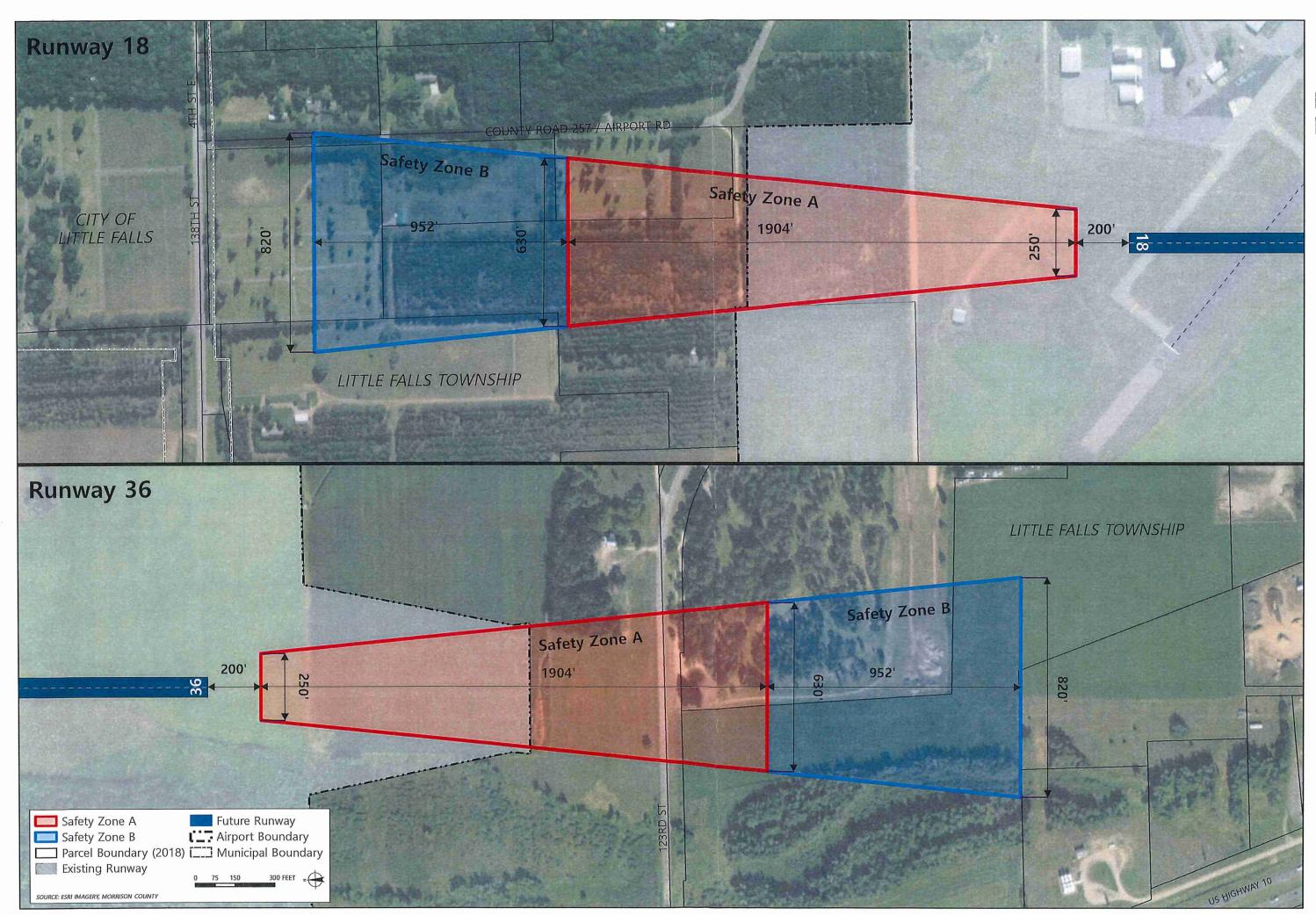


Land Use Zoning Detail **B7: Existing Runway 18/36 La** Little Falls/Morrison County Airport PROJ. NO. 16909 DATE: APRIL 24, 2019 B7:

444 Cedar Str Saint Paul, MI 651.292.4400

TKDA

MORRISON COUNTY



TKDA Little Falls MORRISON COUNTY "HONE OF LINNERPOINT Land Use Zoning Detail Little Falls/Morrison County Airport 18/36 Runway Future PROJ. NO. 16909 DATE: APRIL 24, 2019 B8: