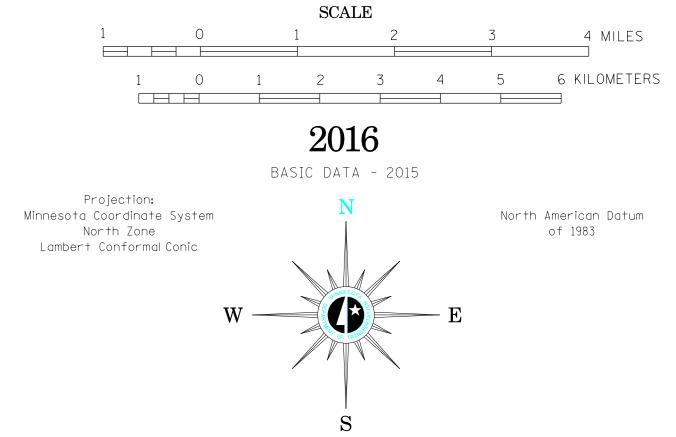


BICYCLE MAP


CLEARWATER COUNTY MINNESOTA

PREPARED BY TH

MINNESOTA DEPARTMENT OF TRANSPORTATION OFFICE OF TRANSPORTATION SYSTEM MANAGEMENT



LEGEND



ROAD AND ROADWAY FEATURES

PROJECTED ROAD	
PRIMITIVE ROAD	=====
UNIMPROVED ROAD	
GRADED AND DRAINED ROAD	
SOIL SURFACE ROAD	
GRAVEL OR STONE ROAD	
BITUMINOUS ROAD	
PAVED ROAD	
DIVIDED ROAD	
TRUNK HIGHWAY UNDER CONSTRUCTION	
ROADS IN UNINCORPORATED COMPACTS,	
EXTENSIONS OF LOCAL ROADS (NOT	
F.A.S.) WITHIN MUNICIPALITIES AND	
FRONTAGE ROADS	
	\
GRADE SEPARATION	=

PARTIAL TRAFFIC INTERCHANGES INDICATING TRAFFIC MOVEMENT

FULL TRAFFIC INTERCHANGE

ROAD SYSTEM DESIGNATIONS
INTERSTATE TRUNK HIGHWAY
u.s. numbered trunk highway (65)
STATE NUMBERED TRUNK HIGHWAY
COUNTY STATE AID HIGHWAY 5
COUNTY ROAD
COUNTY STATE AID IN
ADJOINING COUNTY (24)
TERMINATION OF DESIGNATED ROUTE


BOUNDARIES

NATIONAL OR STATE
COUNTY
CIVIL TOWNSHIP
CONGRESSIONAL TOWNSHIP (U.S. LAND)
CORPORATE LINE
SECTION LINE
CONGESTED AREA
INDIAN RESERVATION \triangle

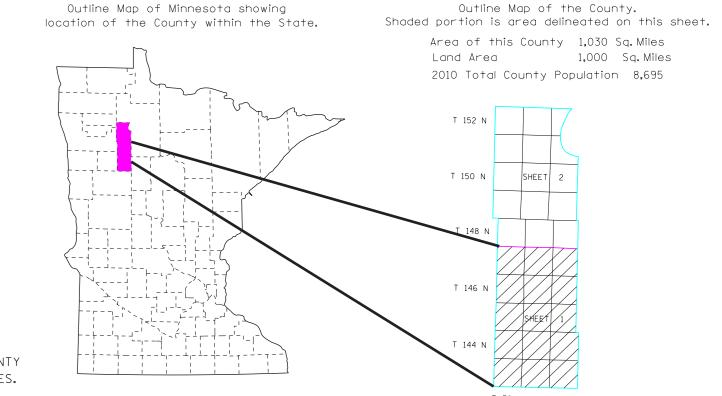
DRAINAGE

INTERMITTENT STREAM
NARROW STREAM
WIDE STREAMS
LAKE OR POND

CITY CENTERS



INCORPORATED CITY (GE



GENERAL HIGHWAY MAP

SHEET 1 OF 2