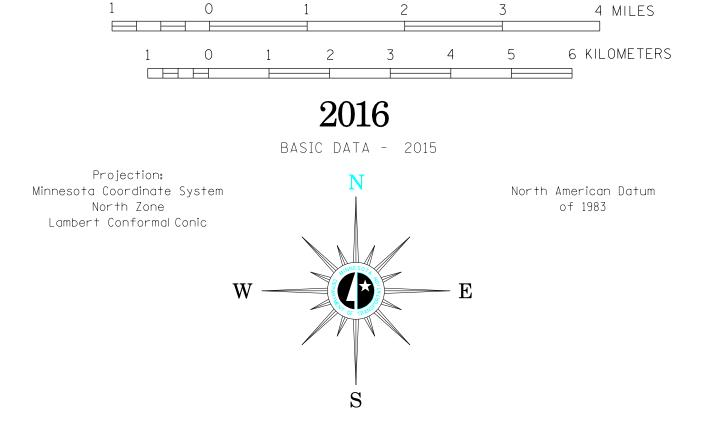


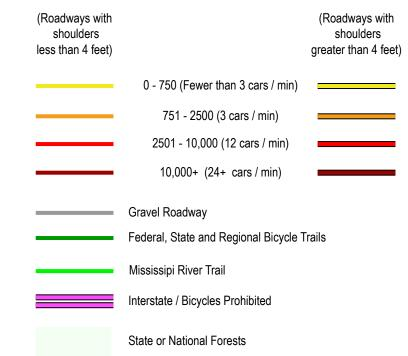
BICYCLE MAP POLK COUNTY MINNESOTA

PREPARED BY THE


MINNESOTA DEPARTMENT OF TRANSPORTATION
OFFICE OF TRANSPORTATION SYSTEM MANAGEMENT



LEGEND



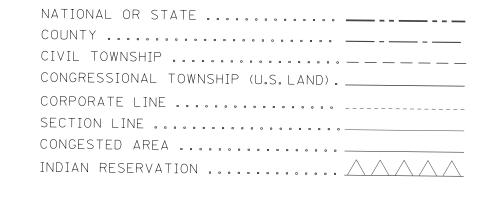
ROAD AND ROADWAY FEATURES



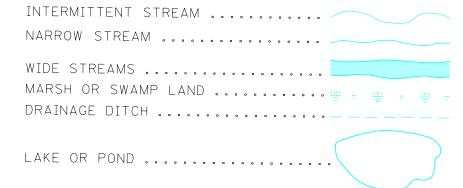
ROAD SYSTEM DESIGNATIONS

	^ ^ ^
INTERSTATE TRUNK HIGHWAY	$\left(35\right)$
U.S. NUMBERED TRUNK HIGHWAY	
STATE NUMBERED TRUNK HIGHWAY	[18
COUNTY STATE AID HIGHWAY	^
COUNTY ROAD	$\langle 1 \rangle$
COUNTY STATE AID IN	
ADJOINING COUNTY (24)	(34)
TERMINATION OF DESIGNATED ROUTE	

BOUNDARIES



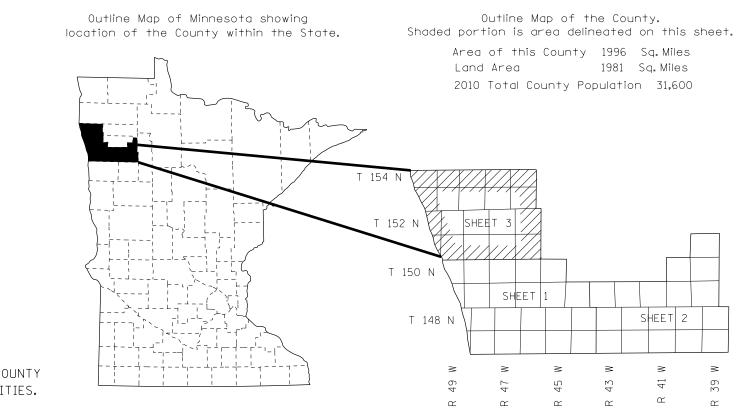
DRAINA



CITY CENTERS







GENERAL HIGHWAY MAP